

South Placer Municipal Utility District

Policy 3225 - Joint Use of the District's Easements and Access Roads

Joint Use Feasibility Study

September 6, 2018



Policy 3225 - Joint Use of the District's Easements and Access Roads

The purpose of this policy is to provide guidance for the potential joint use of the District's easements and access roads with other local governmental jurisdictions [e.g. for a pedestrian and bicyclist pathway to provide for the public recreation] where such joint use is practicable and in the best interest of the District and its customers.



Contacts: Karen Garner, Parks and Recreation Director City of Rocklin

Aaron Hoyt, Sr. Planner Placer County Transportation Planning Agency

Stephanie Holloway, Sr. Engineer Placer County Public Works

Andy Fisher, Parks Administrator Placer County Parks and Recreation



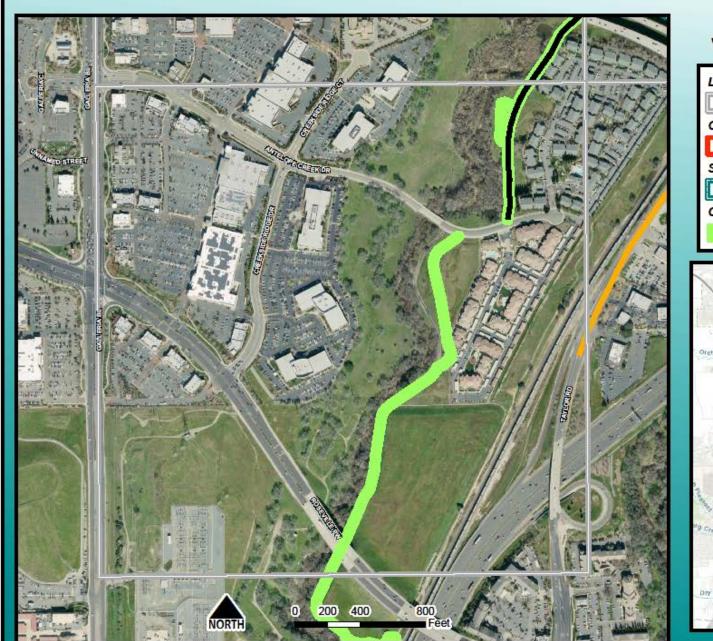


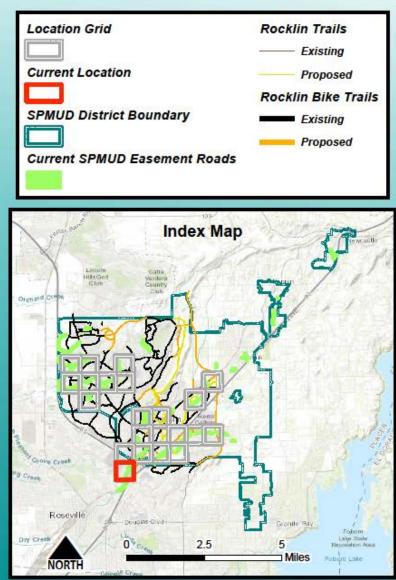
<u>Class I</u> Bike Path provides a completely separated facility designed for the exclusive use of bicycles and pedestrians with minimal crossflows by motorists.

<u>Class II</u> Bike Lane provides a restricted right-of-way designated for the exclusive or semi-exclusive use of bicycles with through travel by motor vehicles or pedestrians prohibited, but with vehicle parking and crossflows by pedestrians and motorists permitted.

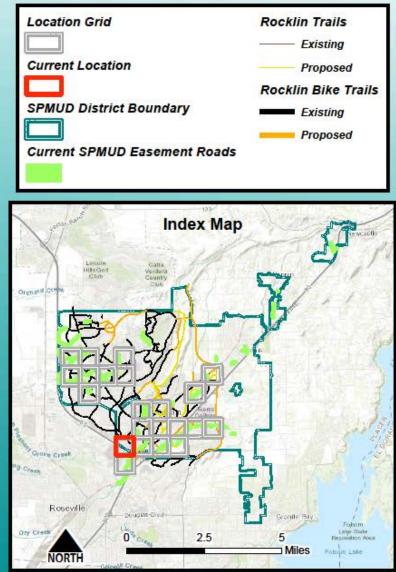
<u>Class III</u> Bike Route provides a right-of-way designated by signs or permanent markings and shared with pedestrians and motorists.

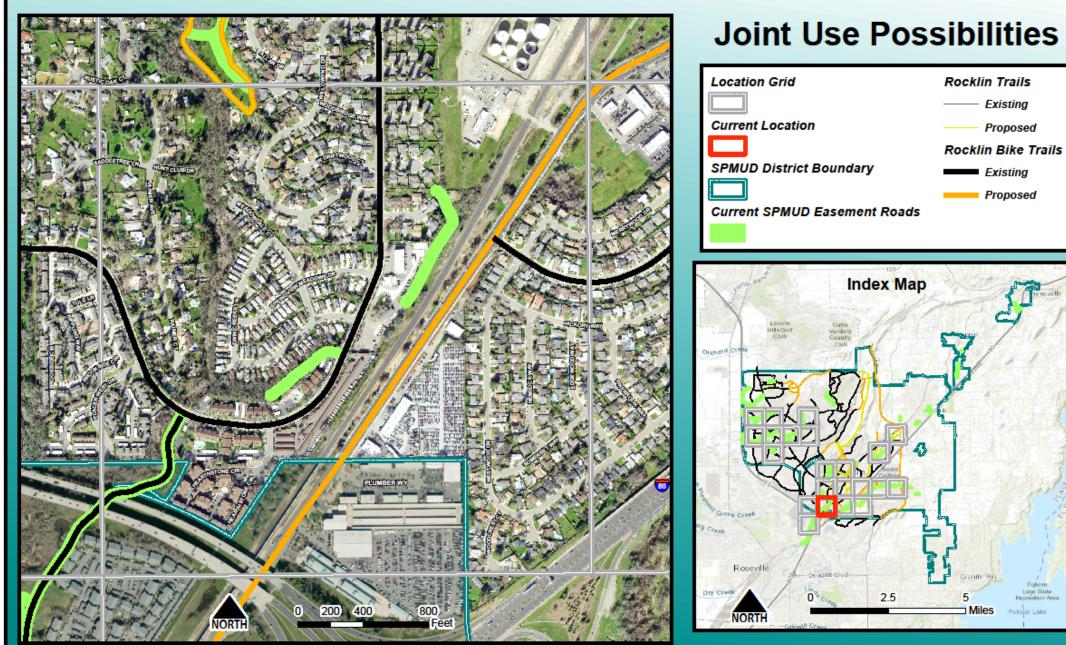












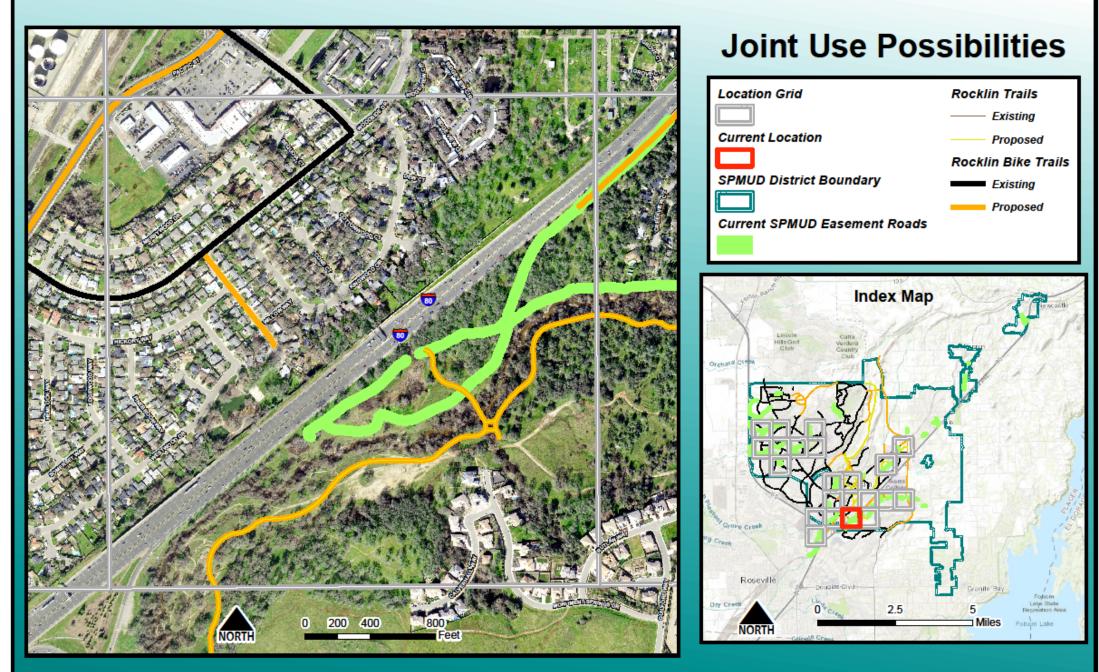
- Existing

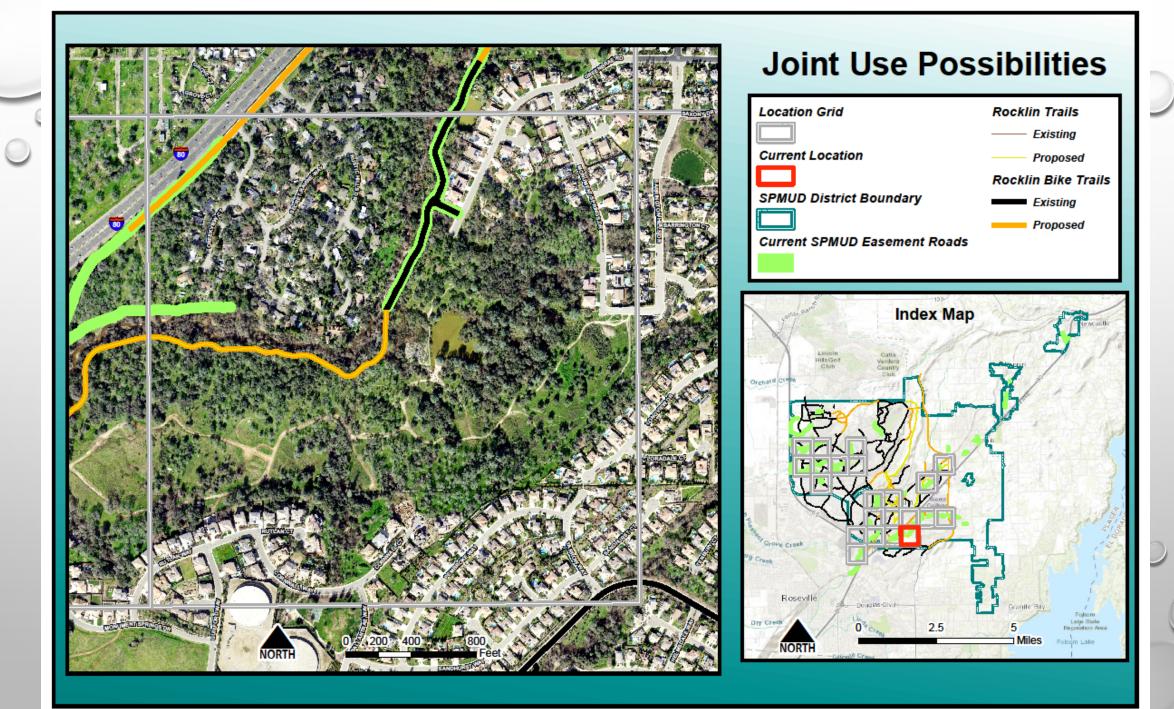
Proposed

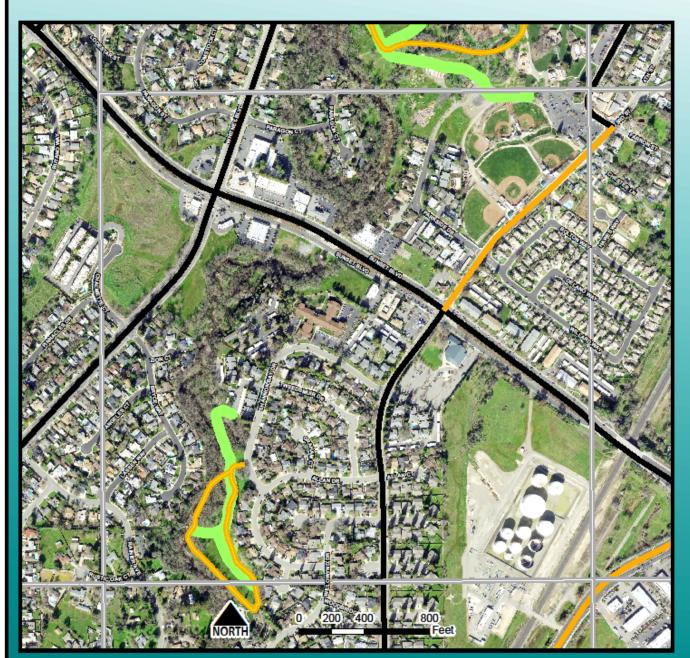
Existing Proposed

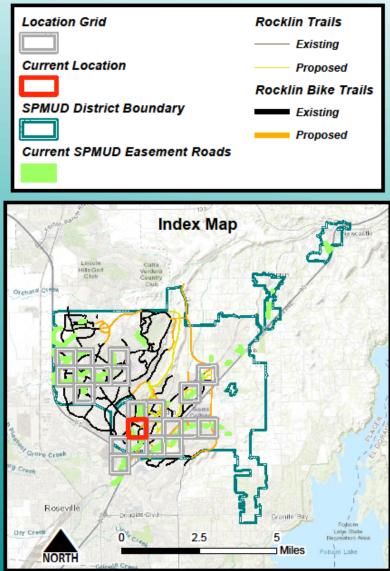
Miles

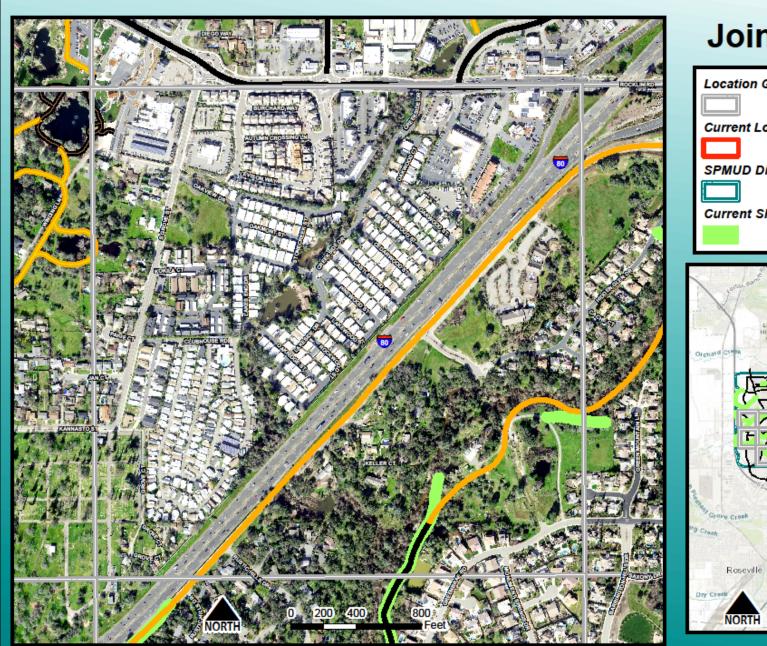
Ealson Lake

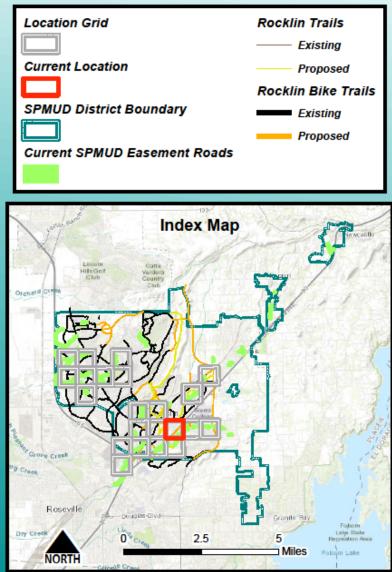


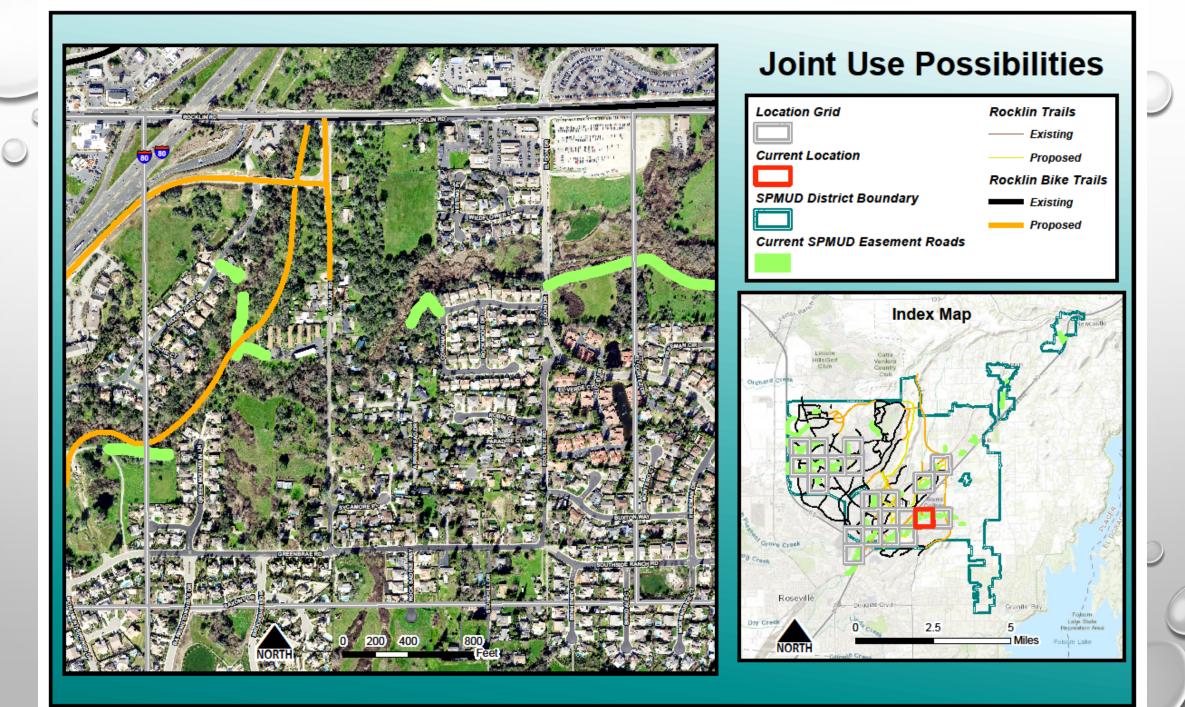




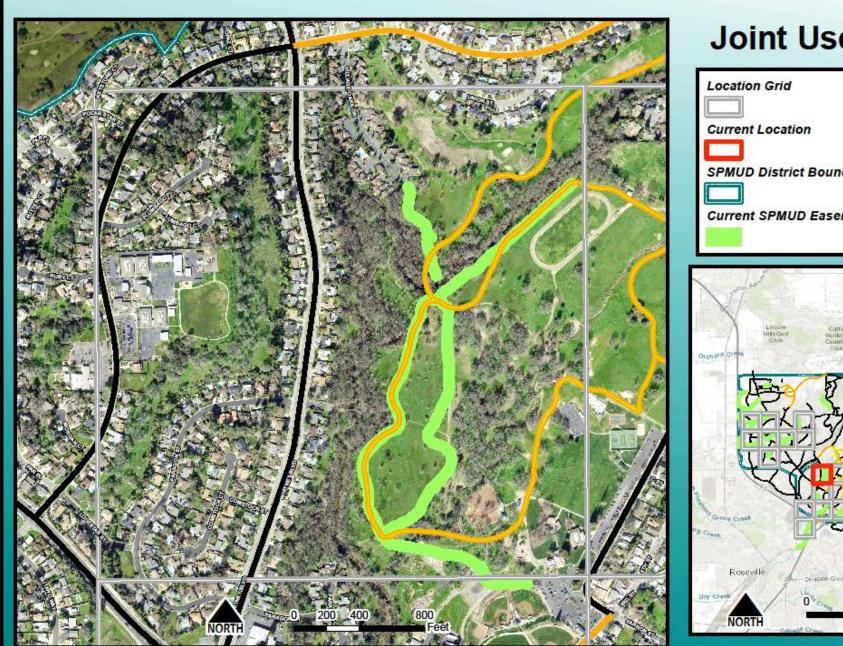


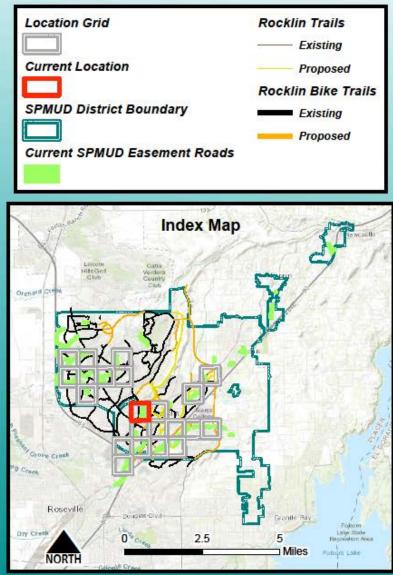


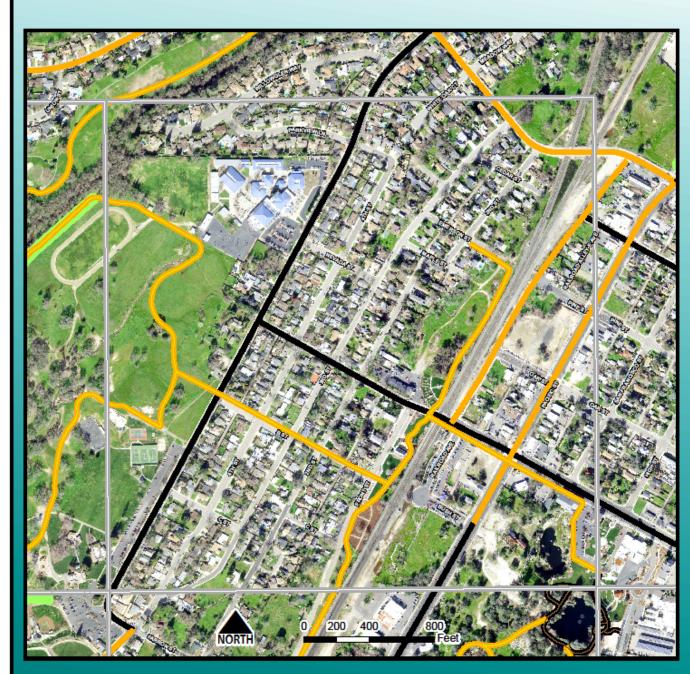


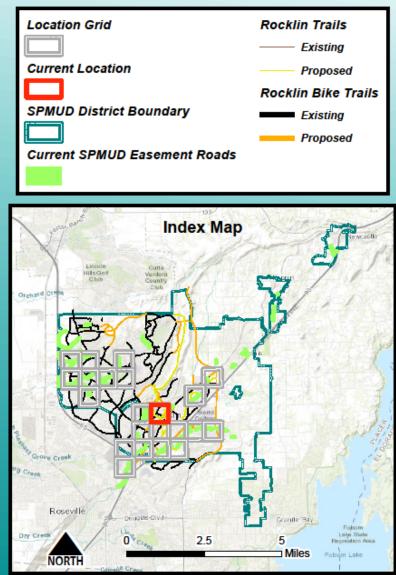


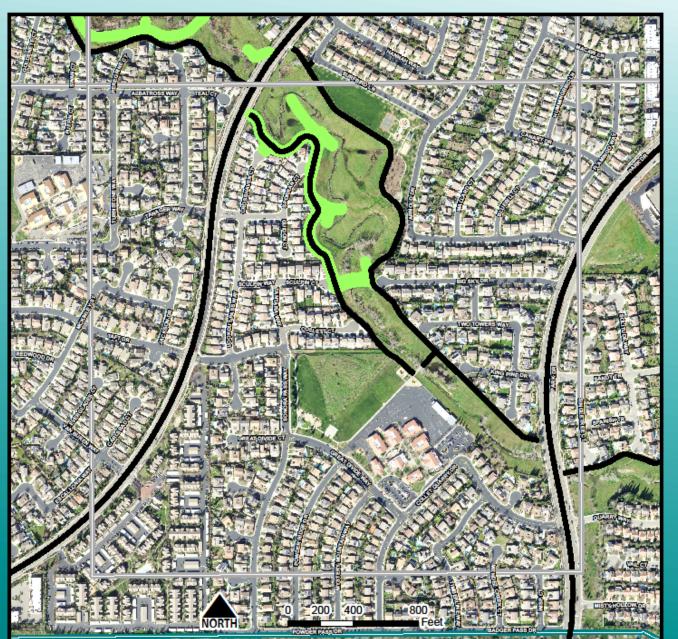


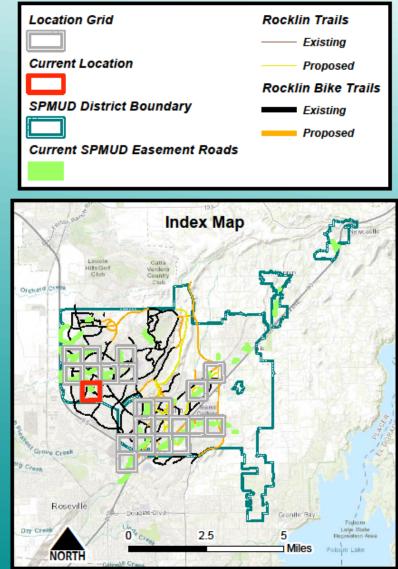


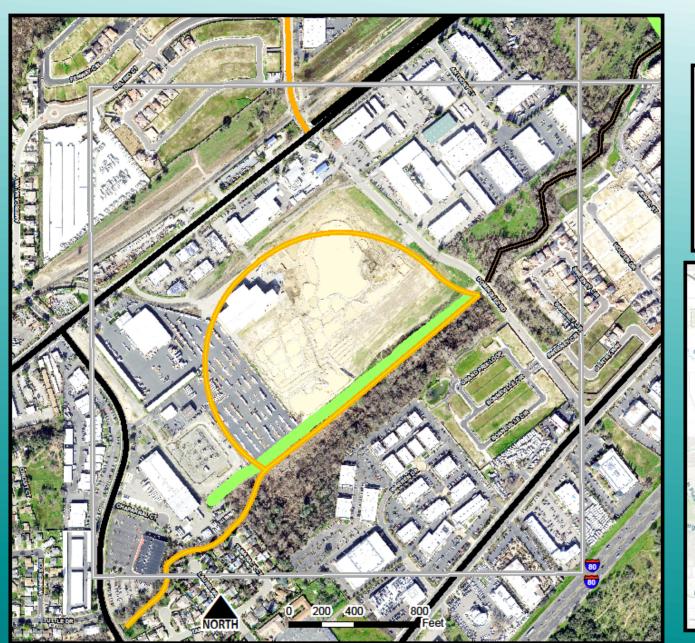


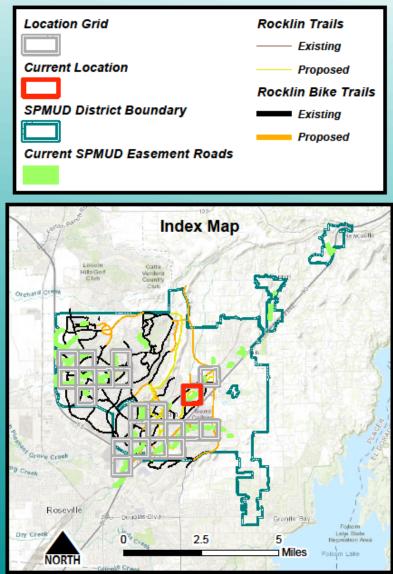




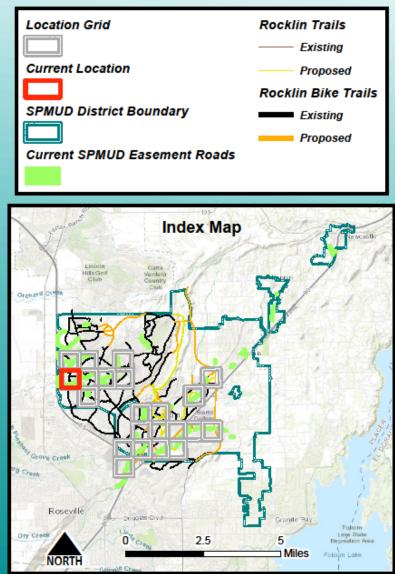




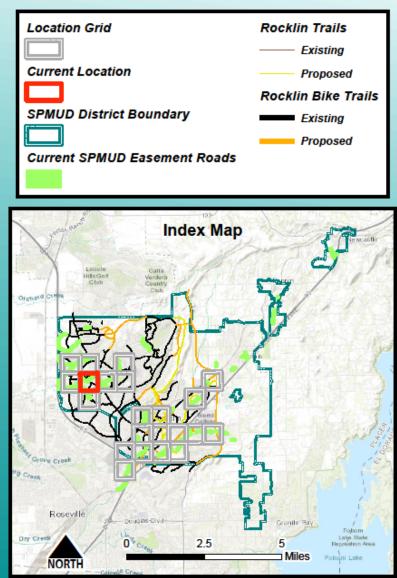


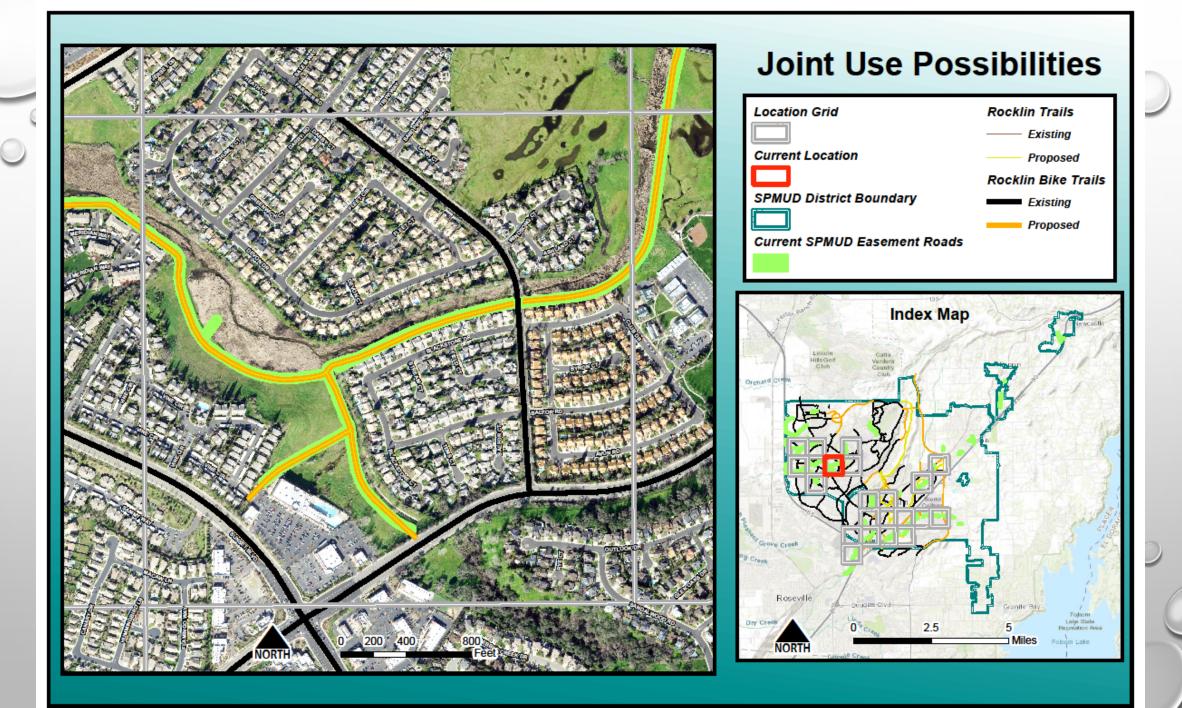




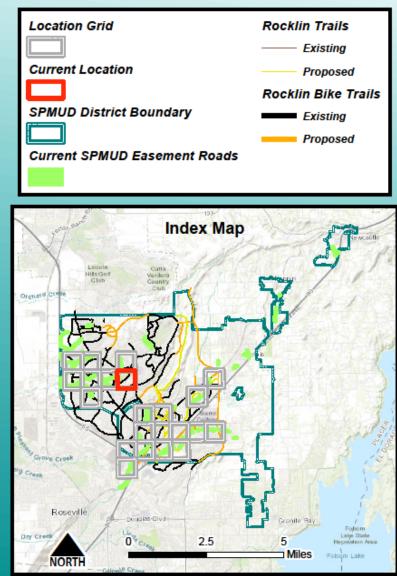







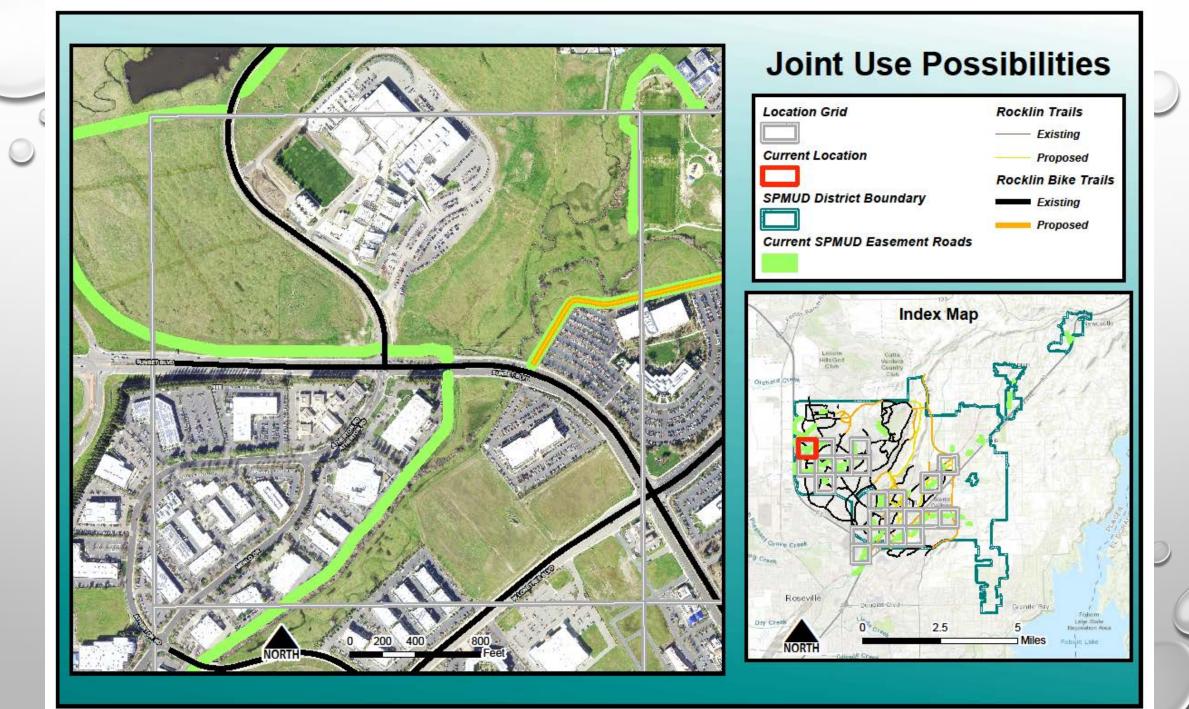


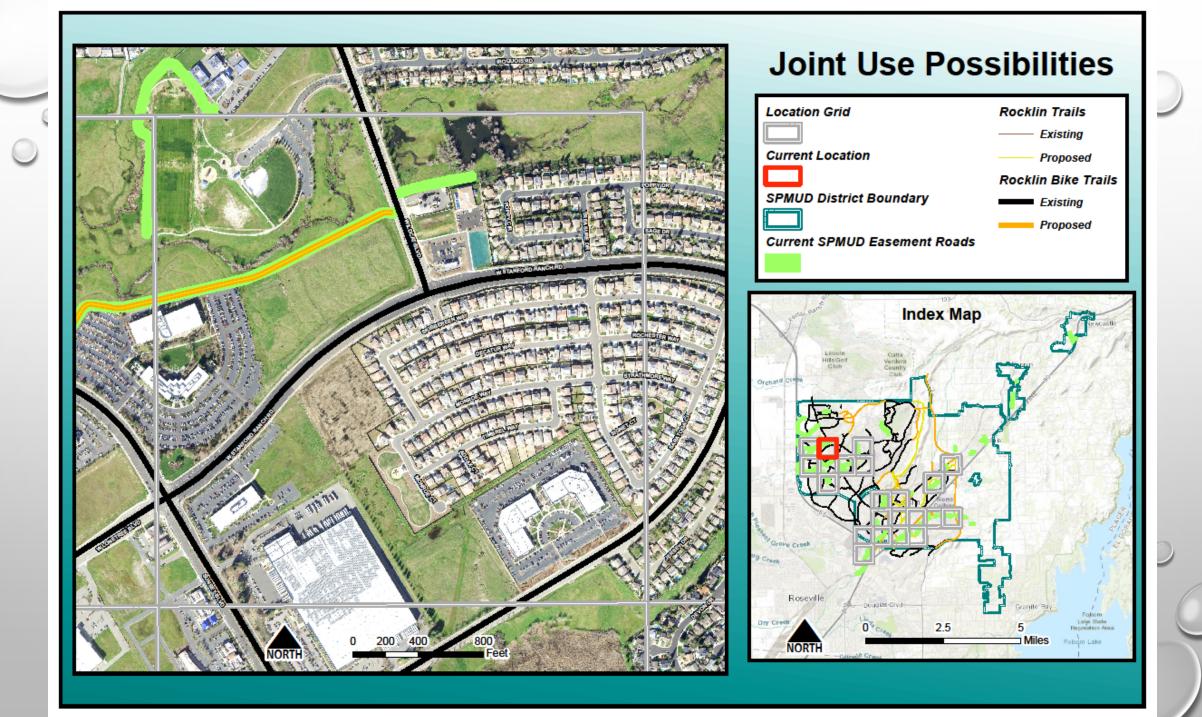


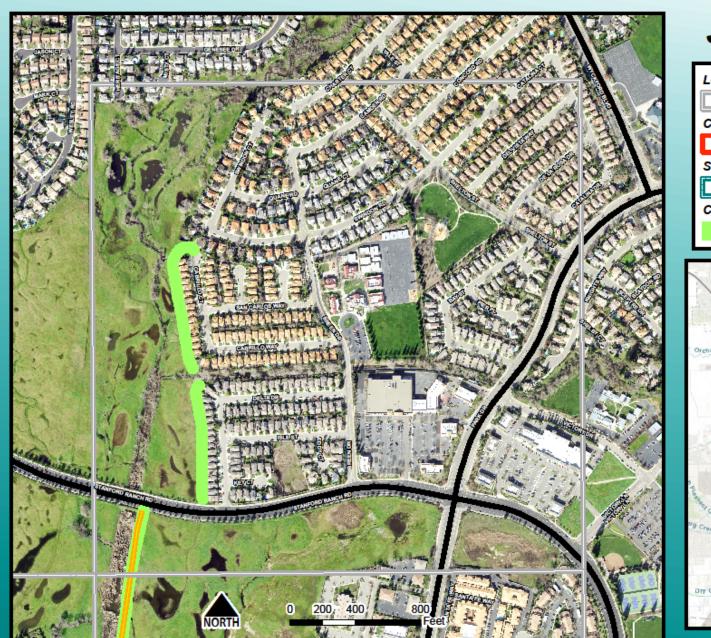


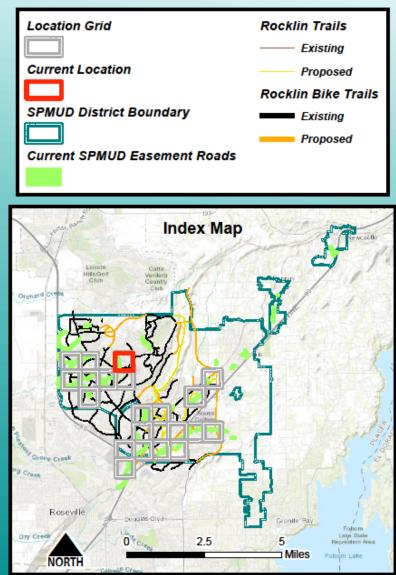












Conclusions:

There appear to be numerous opportunities within the City of Rocklin for the joint use of District Sewer Easements and Access Roads and Class I Bike trails.

There will be a need for coordination with the Department of Fish and Game and US Army Corps of Engineers for the placement of pavement within certain riparian corridors.

Those easements crossing private property will require permission from the underlying fee title property owners.



There are limited opportunities for joint use in Loomis, Penryn and Newcastle because most of the sewer facilities are located within the street and public rights of way.